EXHIBIT G



GOOGLE EARTH AERIAL IMAGERY 2004 – 2014
















MARICOPA COUNTY FLOOD DISTRICT AERIAL PHOTOGRAPHY

1949 - 2012

(With the subject property marked as APN 124-24-171(A), and the adjacent parcel outlined and marked as APN 124-24-003)





Streets

Feet 0 50 100 200

Date of Photography - February 17th, 1949





Legend


Parcel 124-24-003

Streets

Teet 0 50 100 200

Date of Photography - January 2nd, 1969







---- Streets

Feet 0 50 100 200

Date of Photography - December 15th, 1979








--- Streets.

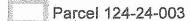
Feet 0 50 100 200

Date of Photography - December 2nd, 1996










Streets



Date of Photography - December 19th, 2001











- Streets



Date of Photography - January 30th, 2006





Aerials_2010_2011_Index

Parcel 124-24-003

Streets

Feet 0 50 100 200

Date of Photography - October 2nd, 2010

